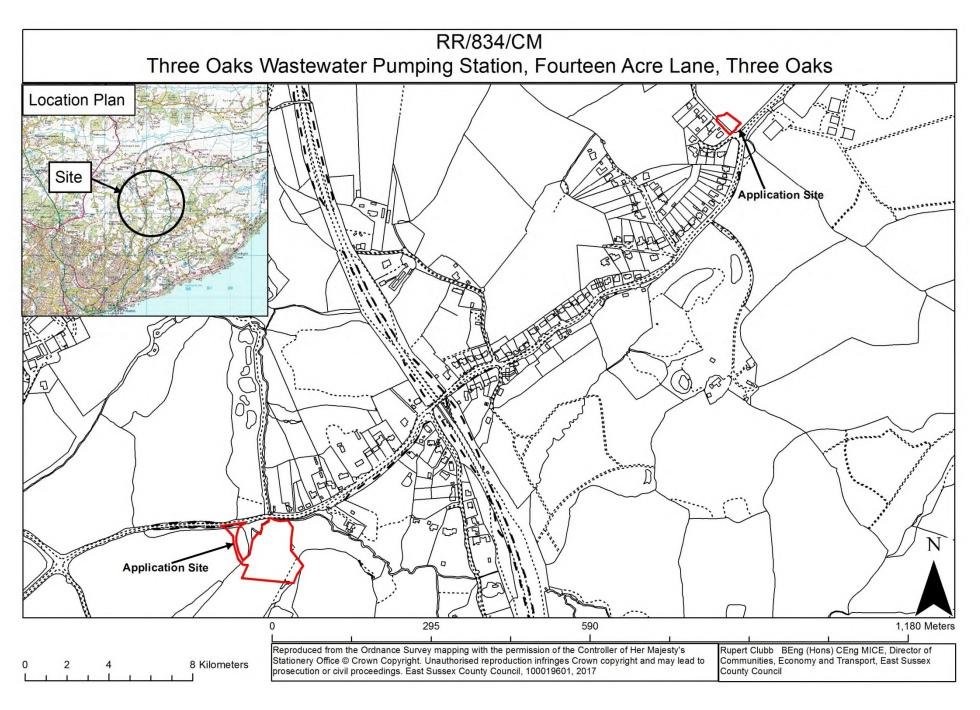
Agenda Item 5A.

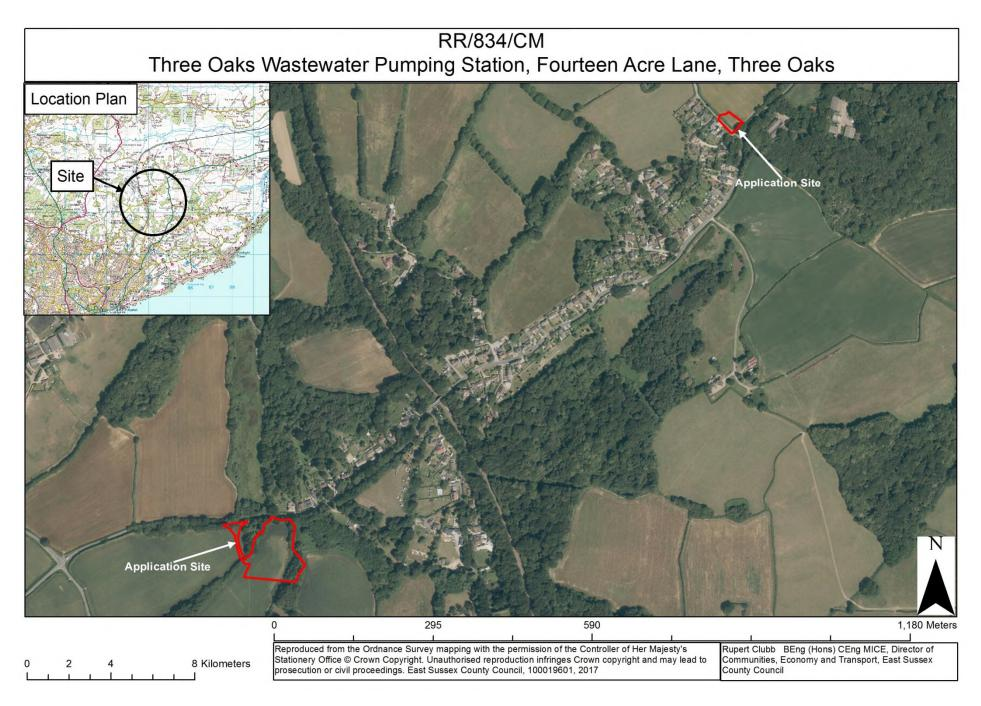
RR/834/CM

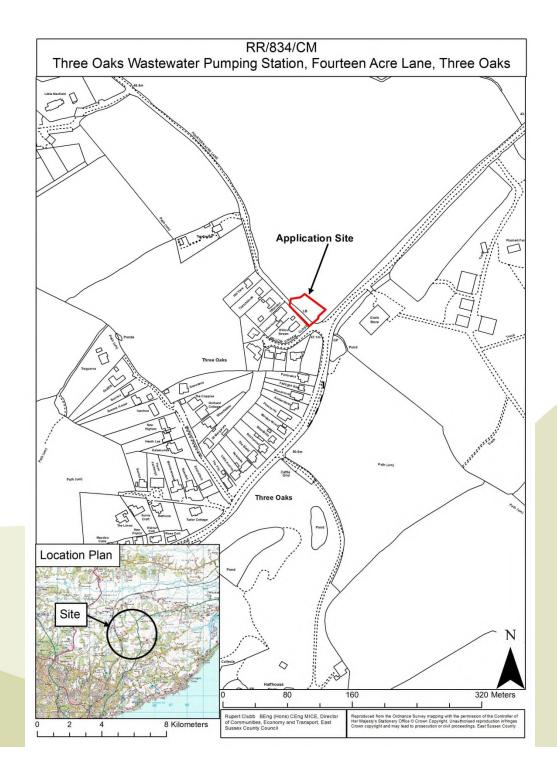
Variation of Condition 2 (Approved drawings) of planning permission RR/741/CM seeking retrospective permission for amendments to the layout and fencing at the pumping station.

Three Oaks Waste Water Pumping Station, Fourteen Acre Lane, Three Oaks









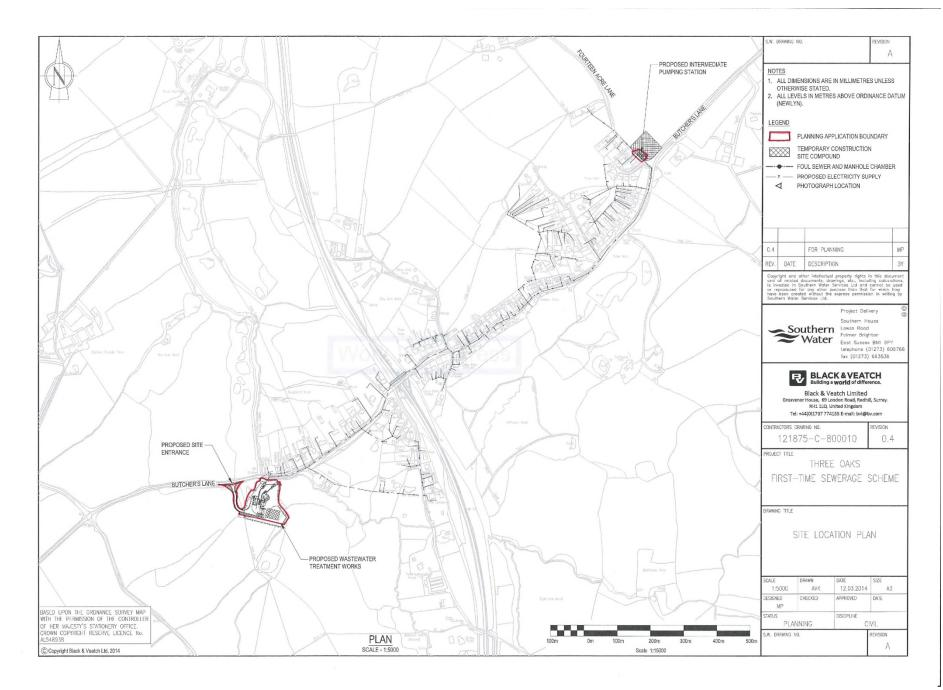
East Sussex County Council



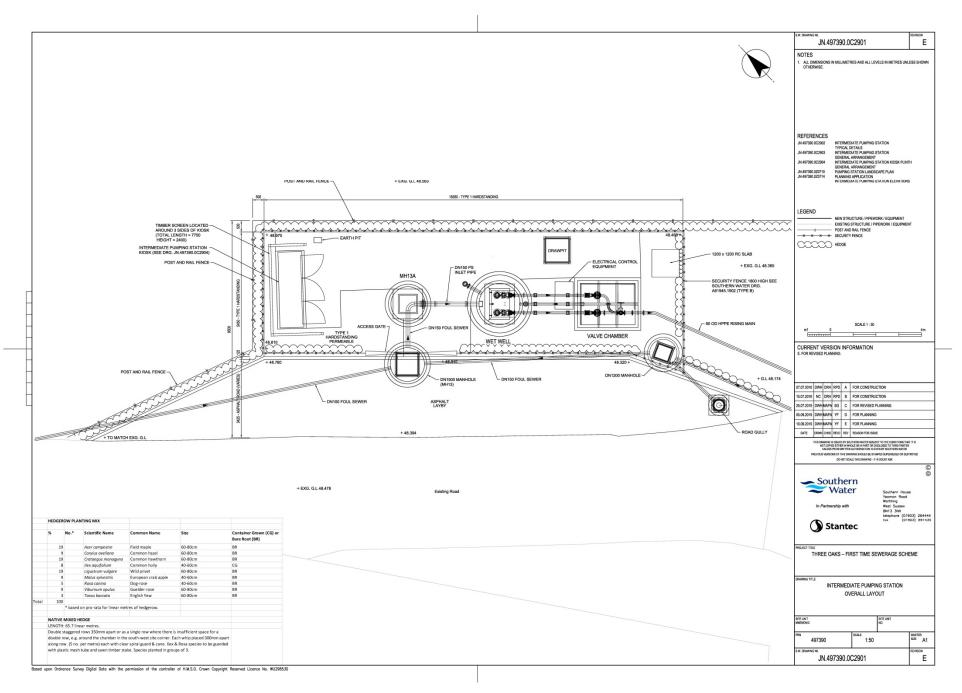
East Sussex County Council



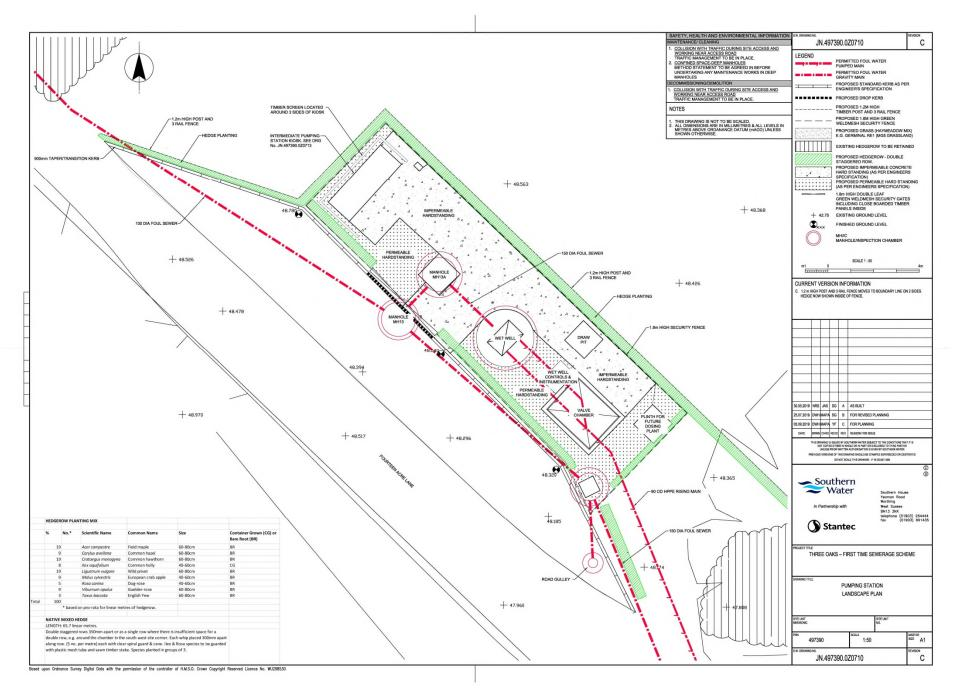
SITE LOCATION PLAN



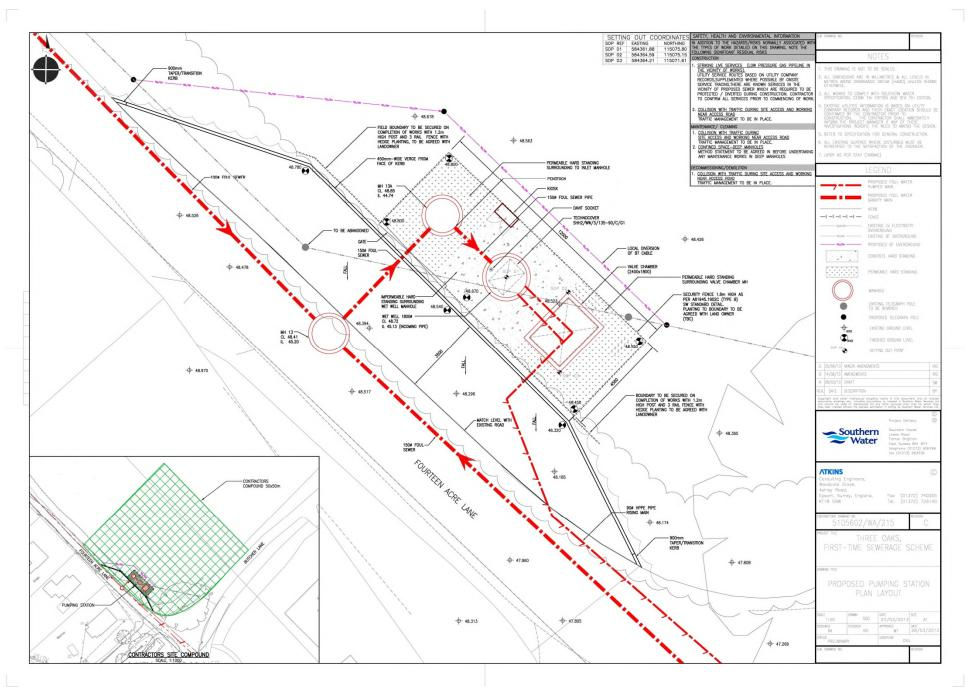
PUMPING STATION OVERALL LAYOUT



PUMPING STATION LANDSCAPE PLAN

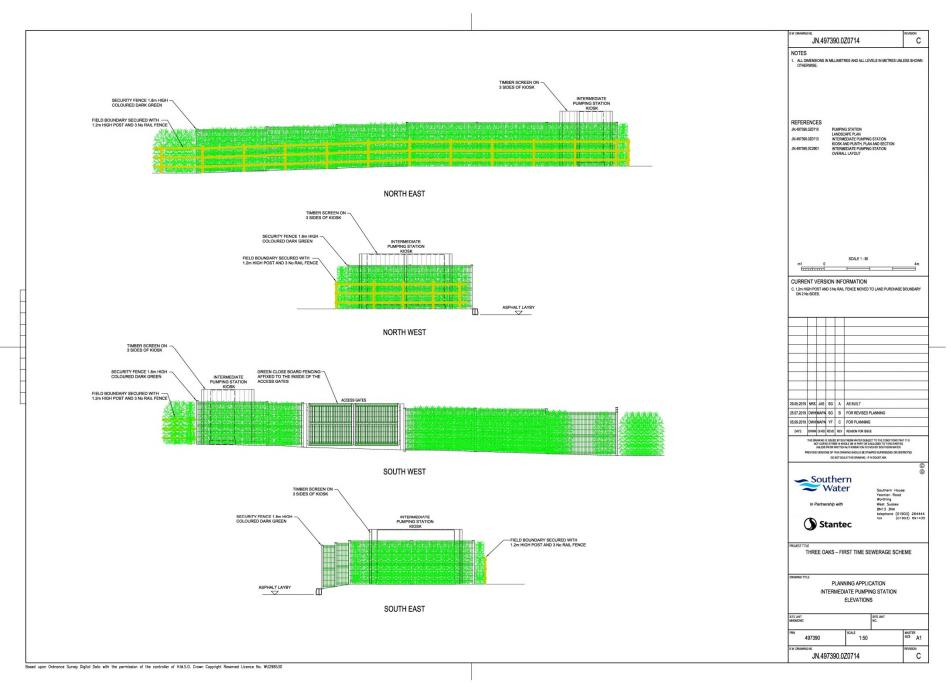


LAYOUT OF PUMPING STATION UNDER PERMISSION RR/741/CM



9

PUMPING STATION ELEVATIONS



View along Fourteen Acre Lane with pumping station on right and Willow Stream (first property) on left



Looking north across pumping station compound from entrance to Willow Stream Close



Looking south-east from road across to the pumping station compound



View looking north-west to the rear of the pumping station compound



View from south-eastern side of compound looking west to the Willow Stream property



Inside the compound before completion



The kiosk



An example of vehicles in the lay-by



RR/834/CM

Variation of Condition 2 (Approved drawings) of planning permission RR/741/CM seeking retrospective permission for amendments to the layout and fencing at the pumping station.

Three Oaks Waste Water Pumping Station, Fourteen Acre Lane, Three Oaks

