Traffic Regulation Order:

Rother Parking Proposals





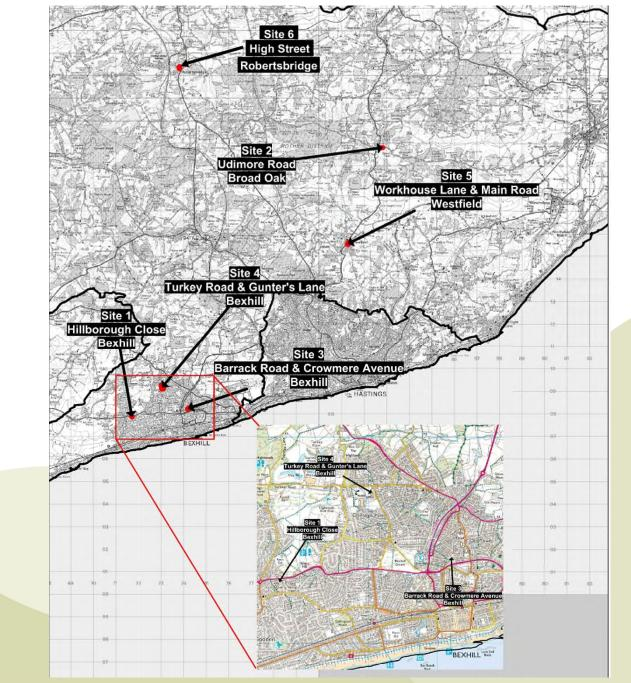
Appendix 1





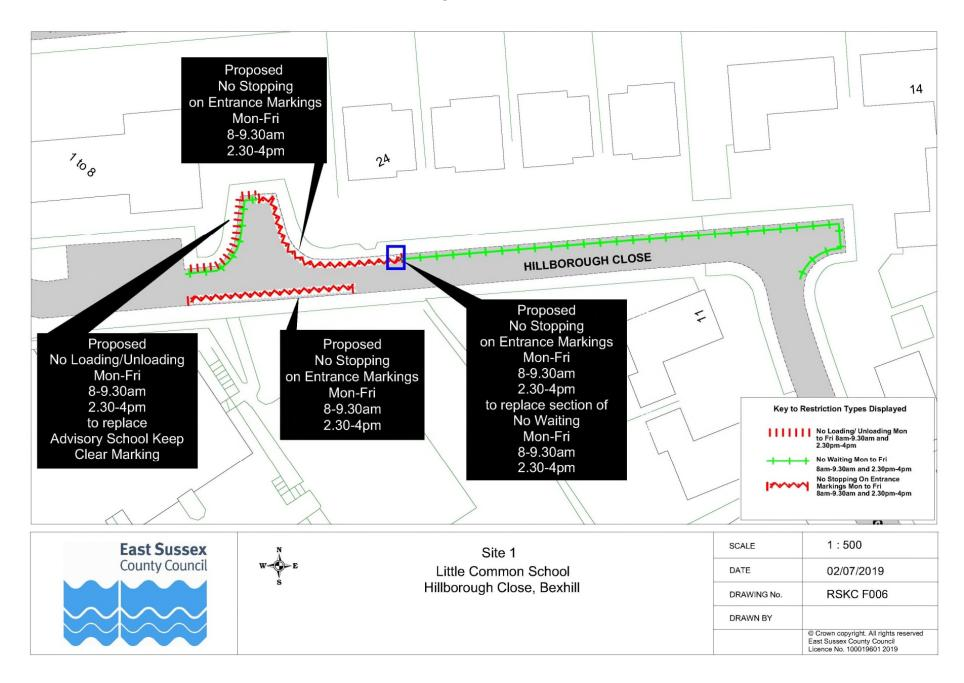
School Keep Clear – Objection locations

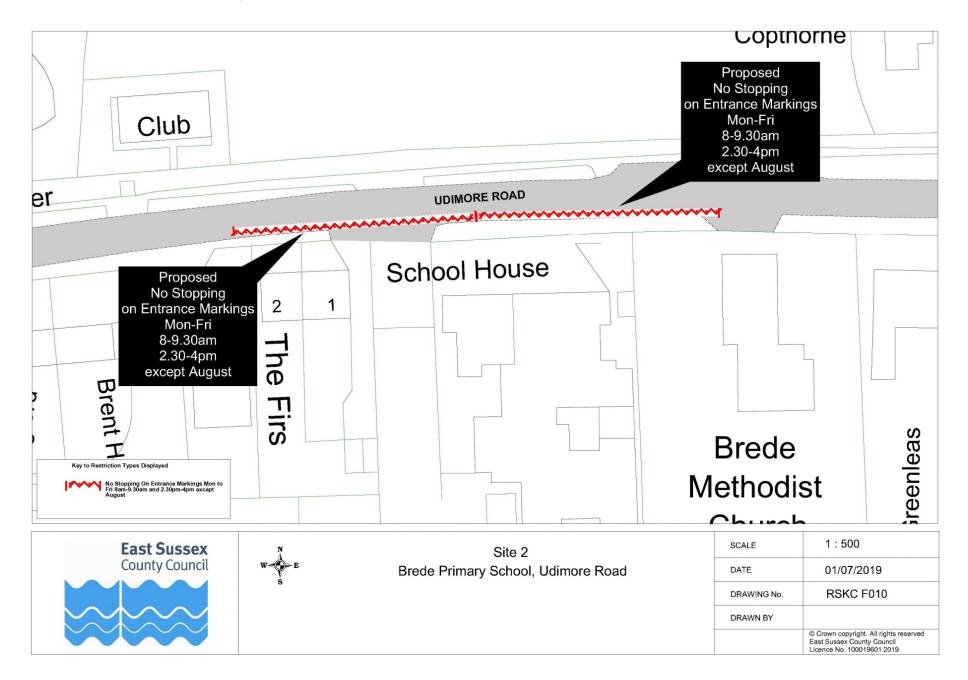
eastsussex.gov.uk



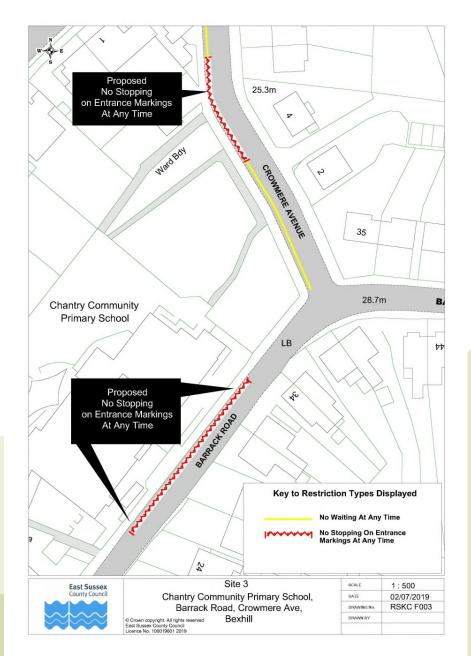
East Sussex County Council

Site 1 - Little Common School, Hillborough Close Bexhill





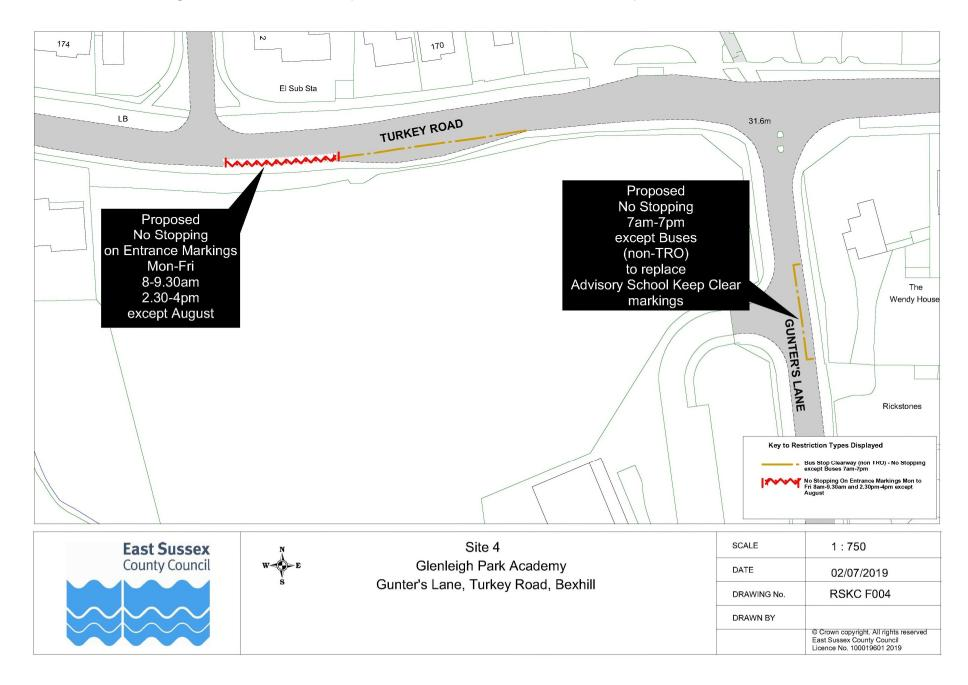
Site 3 - Chantry Community Primary School, Barrack Road and Crowmere Avenue, Bexhill

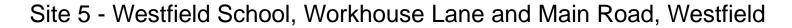


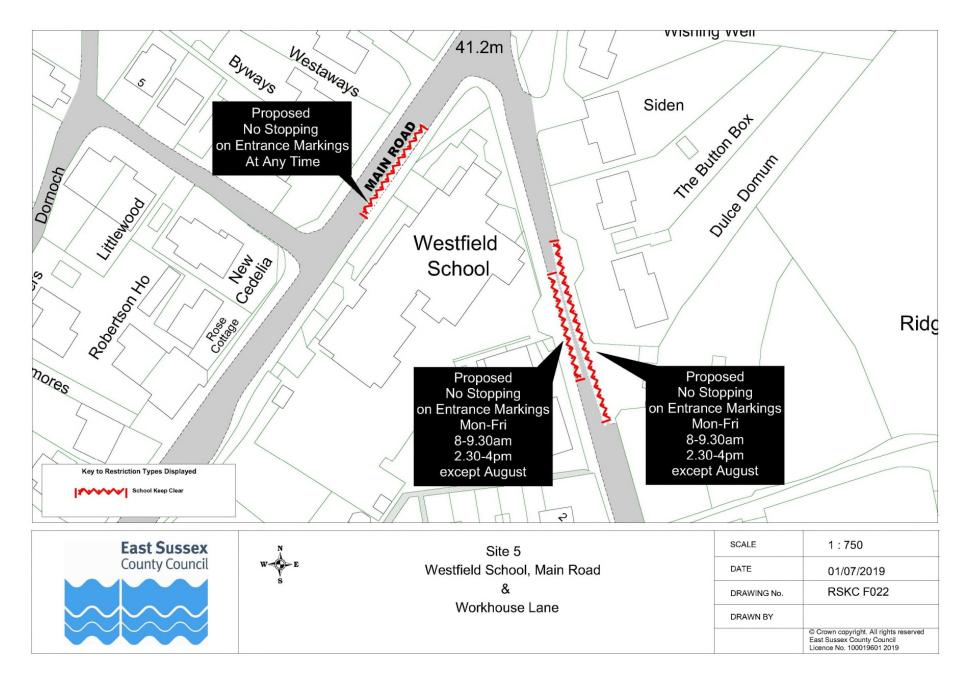
East Sussex County Council



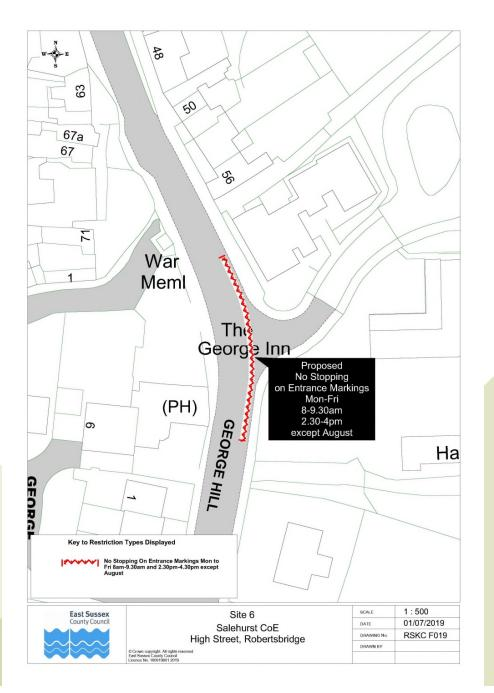
Site 4 - Glenleigh Park Academy, Gunters Lane and Turkey Road Bexhill







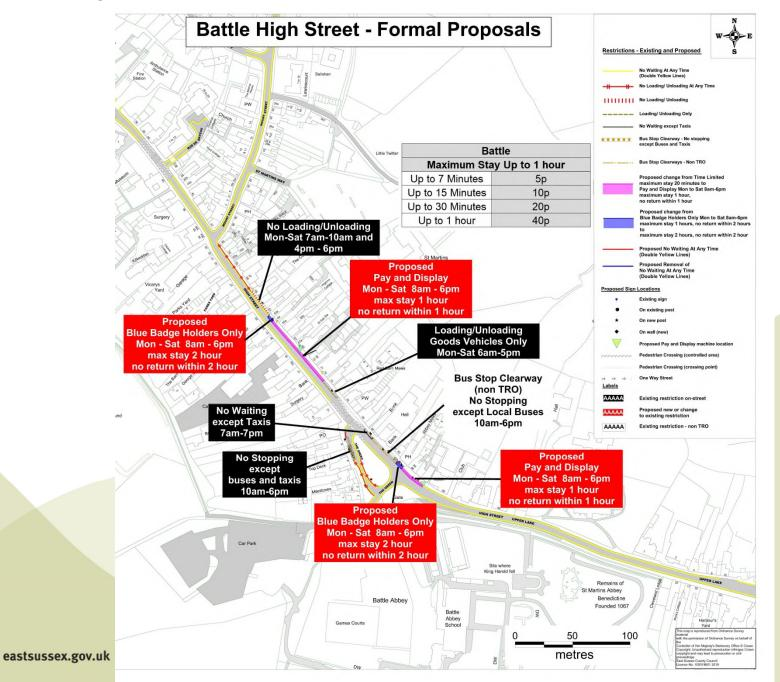
Site 6 - Salehurst CoE, High Street, Robertsbridge



East Sussex County Council

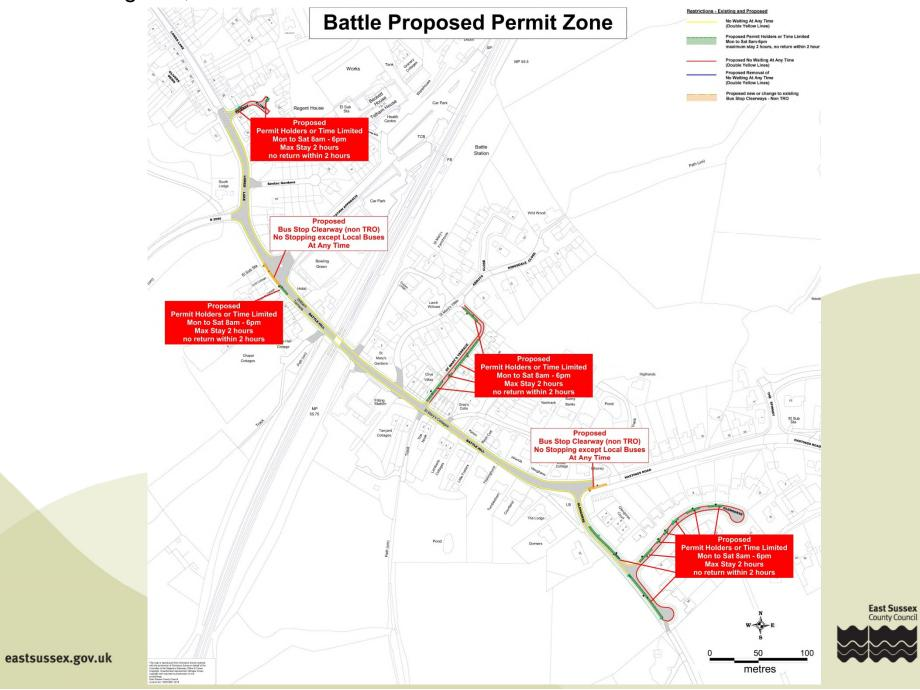


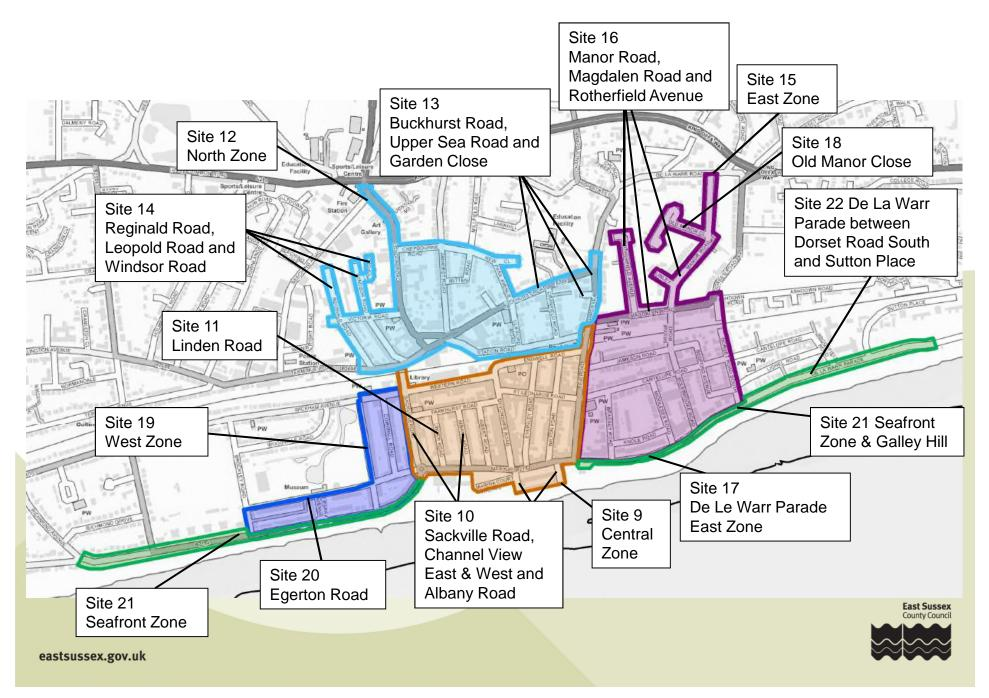
Site 7 - High Street, Battle



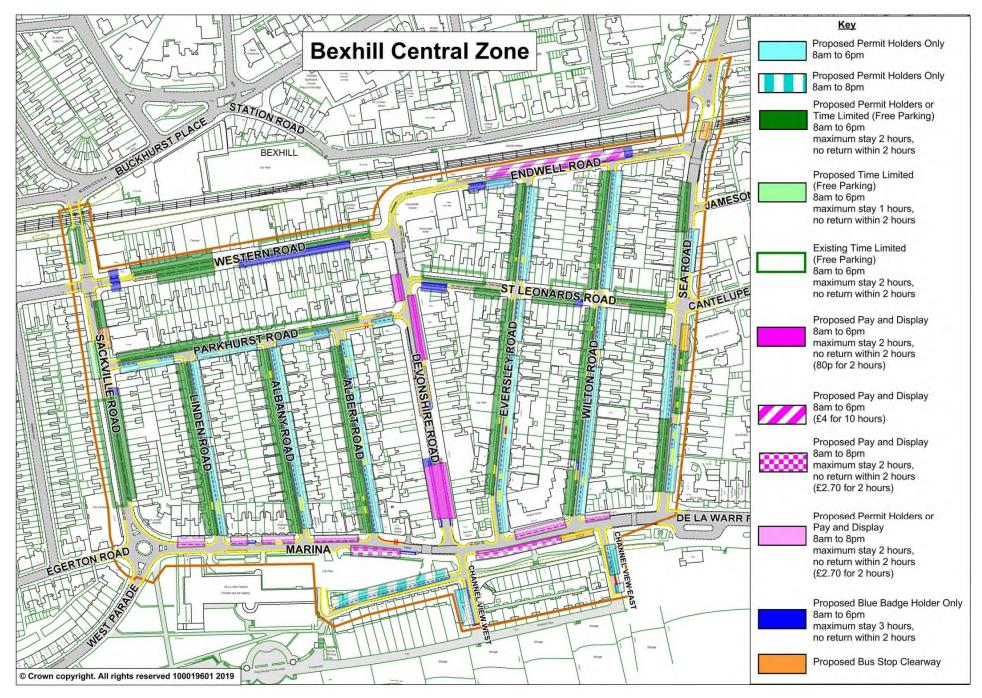
East Sussex County Council

Site 8 - Glengorse, Battle

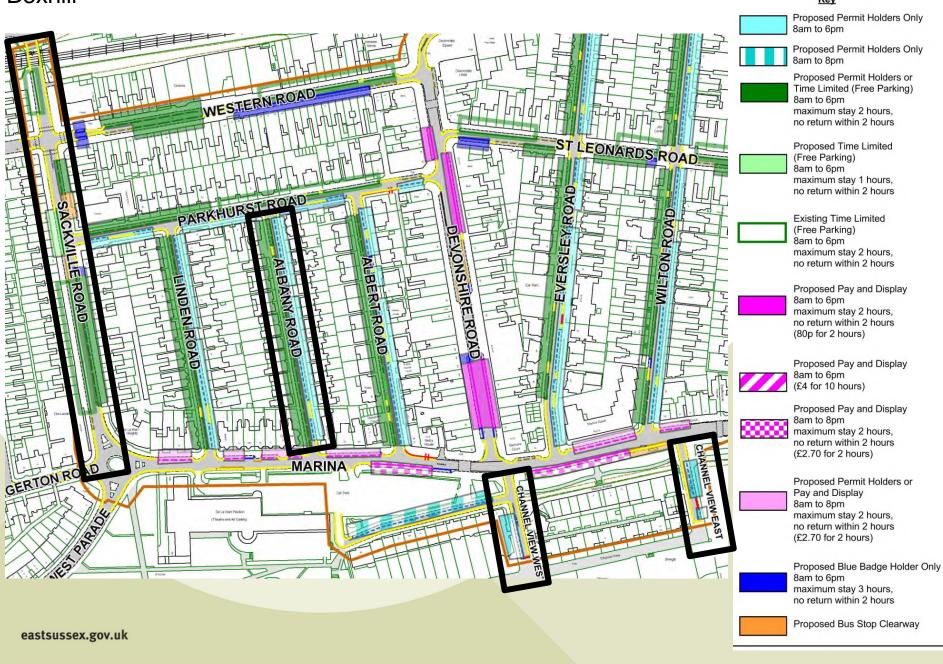


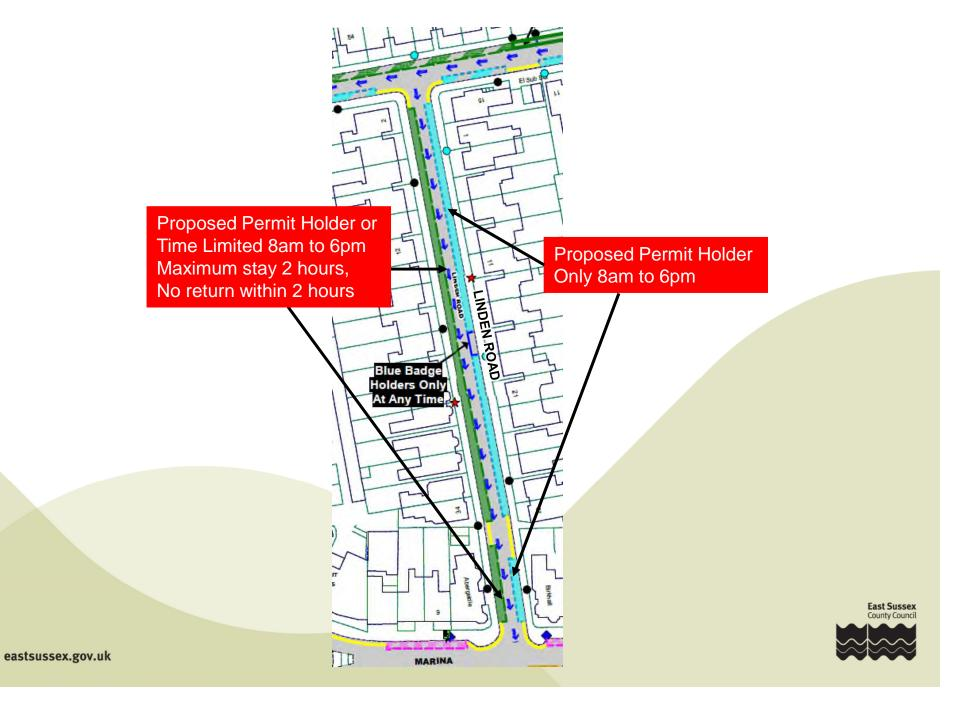


Site 9 - Central Zone Bexhill

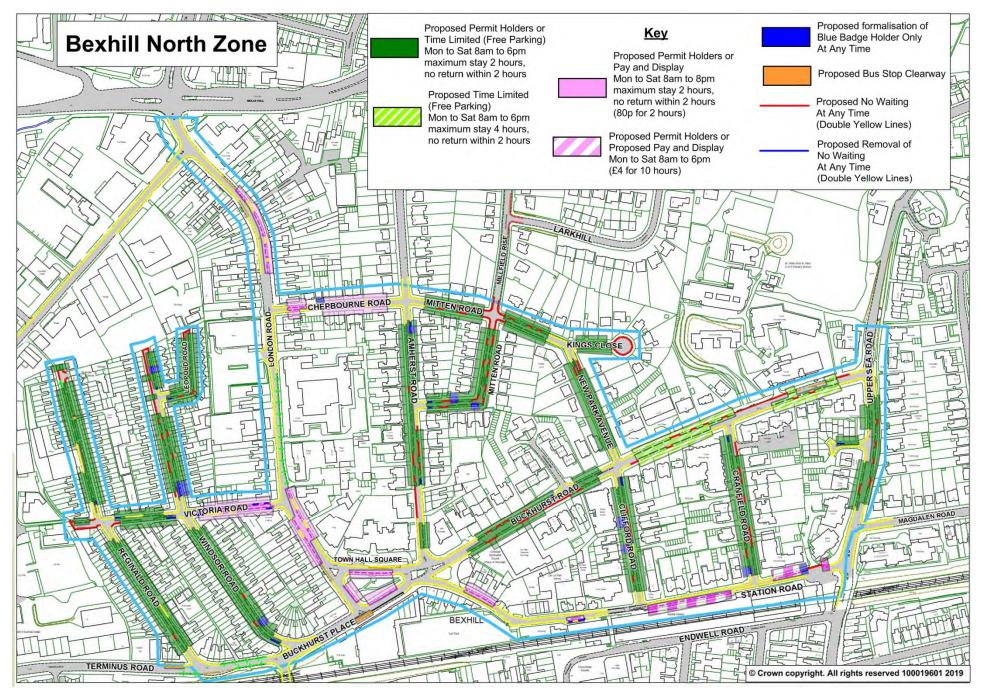


Site 10 - Sackville Road, Channel View East & West and Albany Road Central Zone ¹⁴ Bexhill

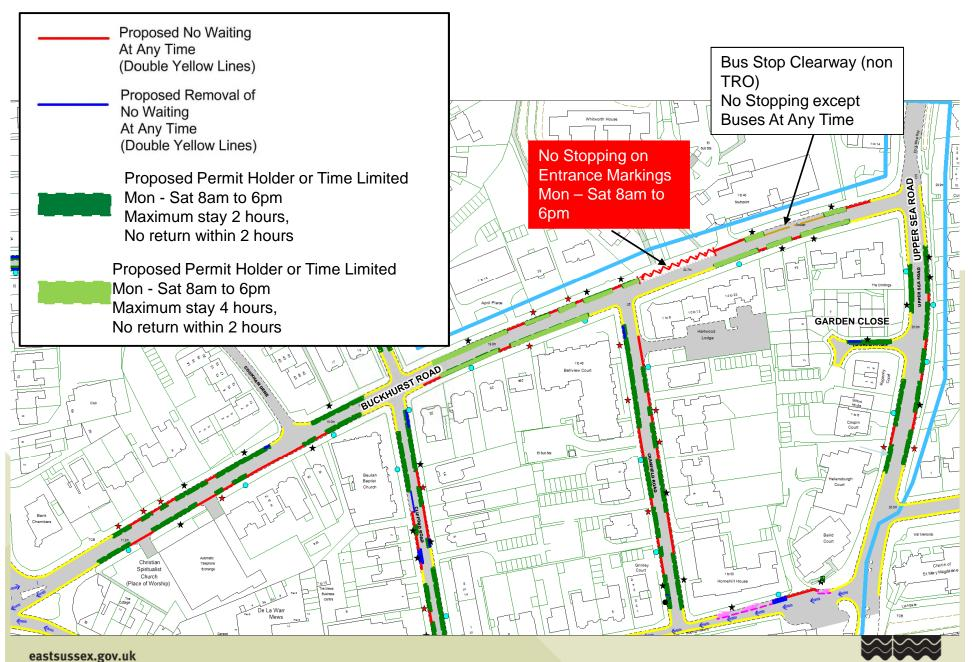




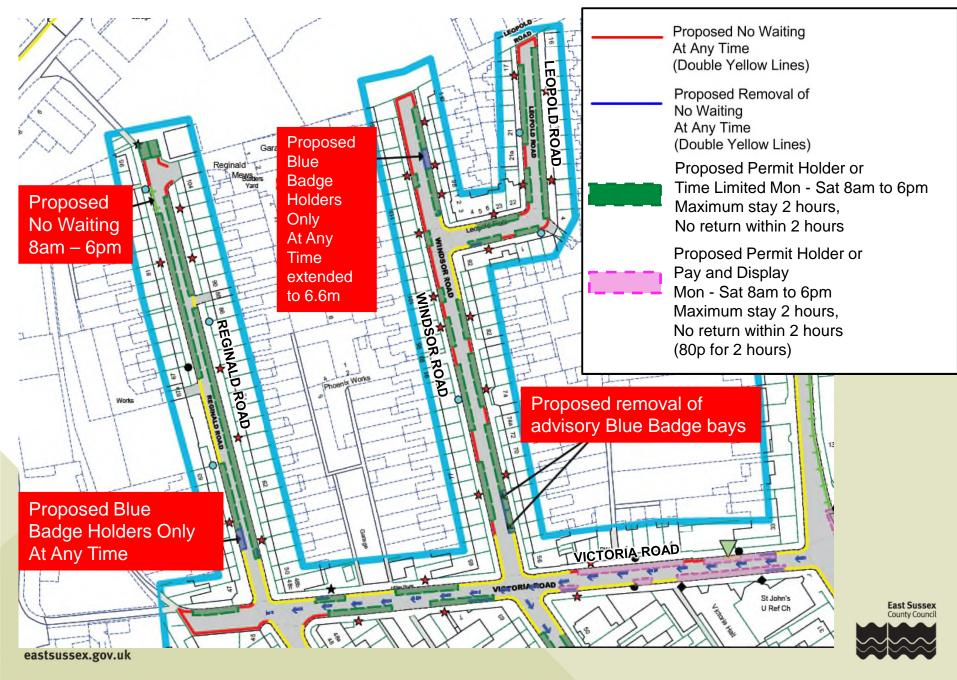
Site 12 - North Zone Bexhill



Site 13 - Buckhurst Road, Upper Sea Road and Garden Close North Zone Bexhill ¹⁷

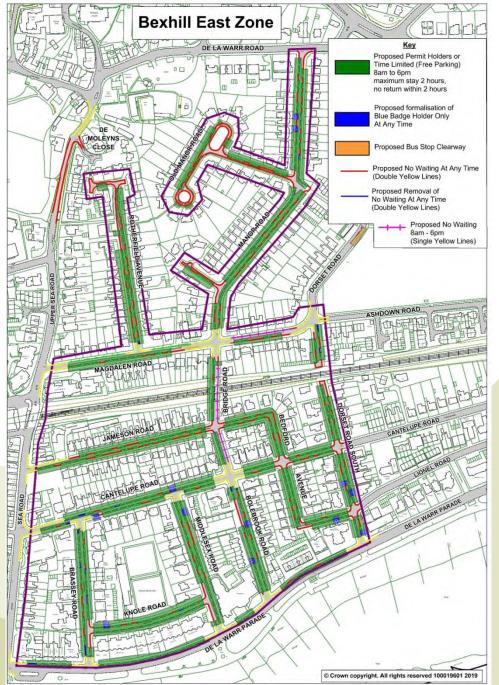


Site 14 - Reginald Road, Leopold Road and Windsor Road North Zone Bexhill



18

Site 15 - East Zone Bexhill

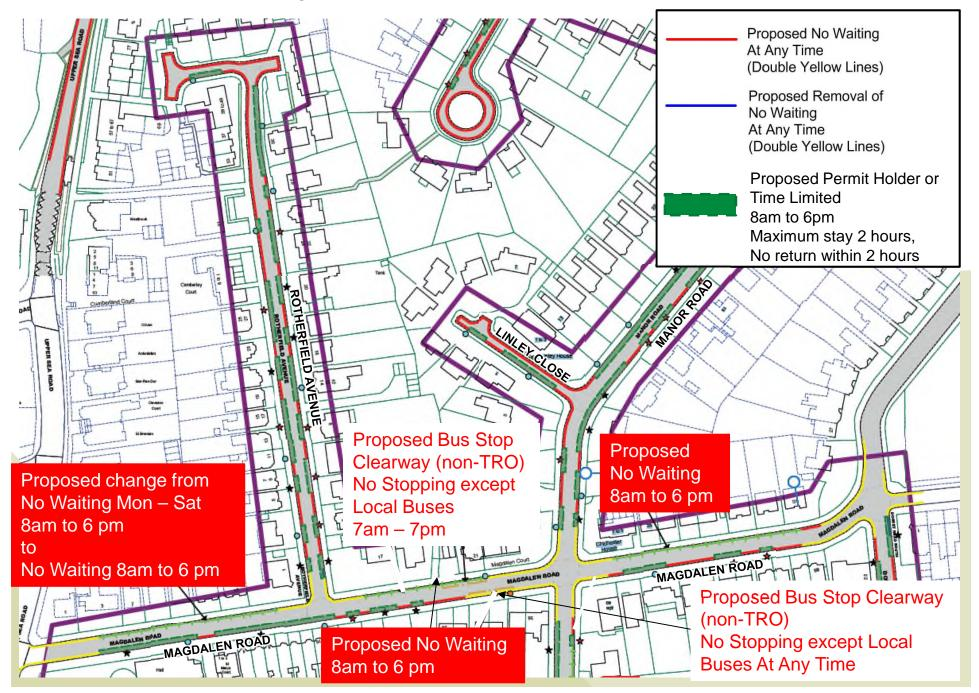


eastsussex.gov.uk

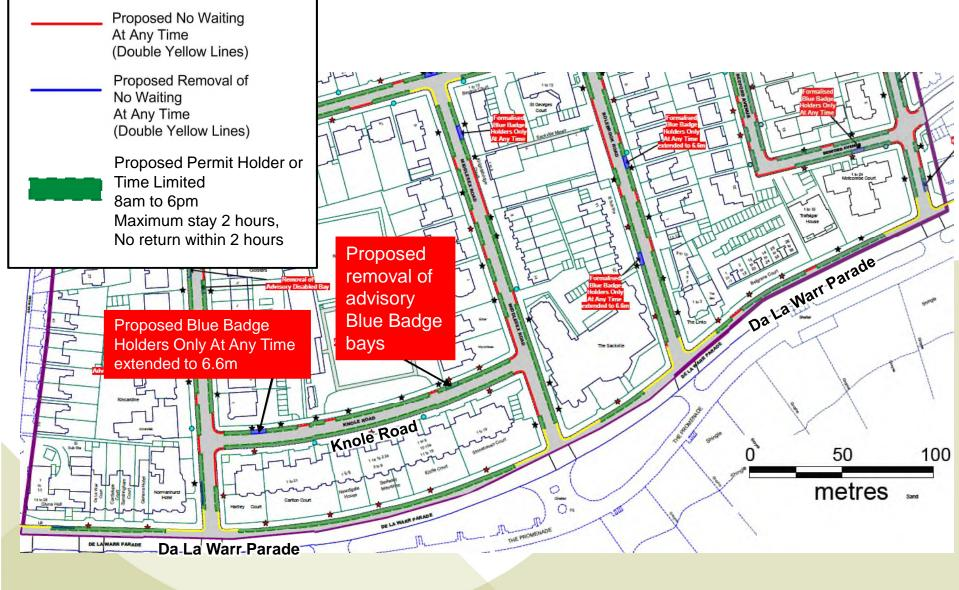
East Sussex County Council



Site 16 - Manor Road, Magdalen Road and Rotherfield Avenue East Zone Bexhill ²⁰



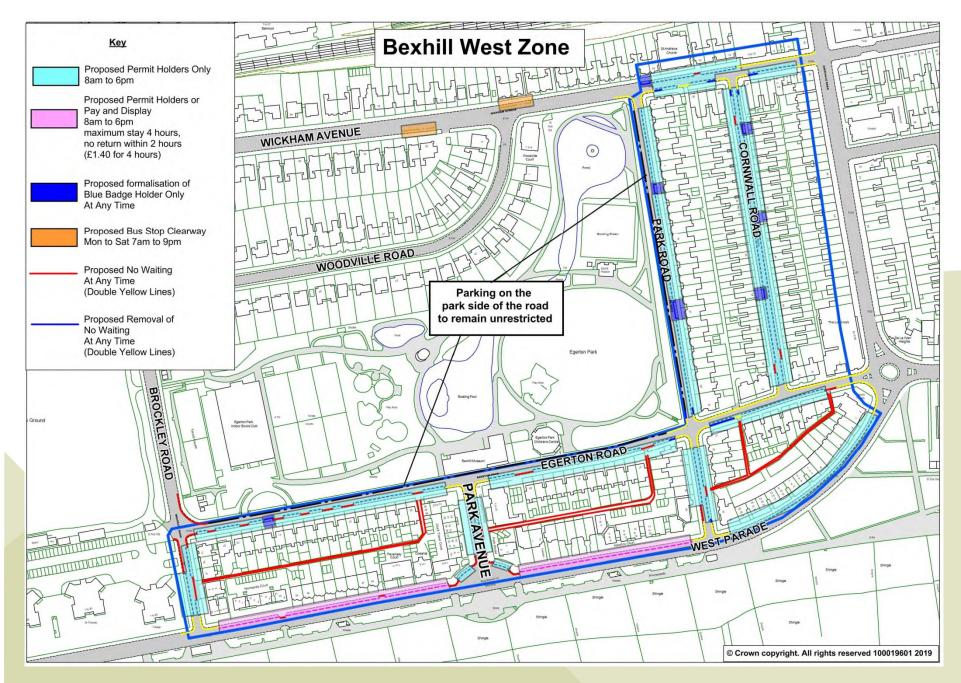
Site 17 - De Le Warr Parade and Knole Road East Zone Bexhill



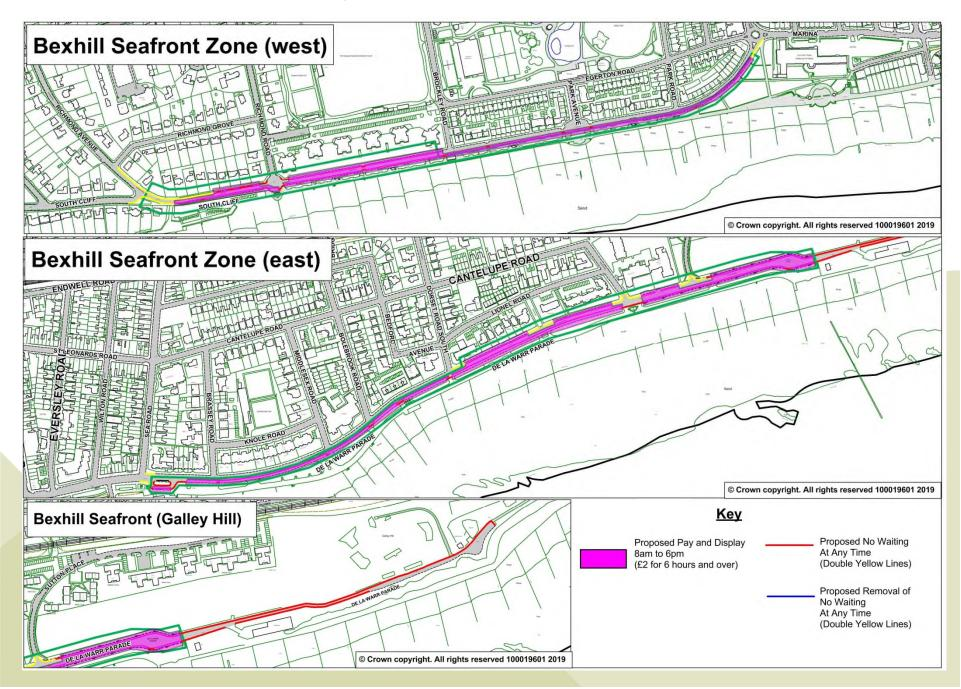
East Sussex County Council

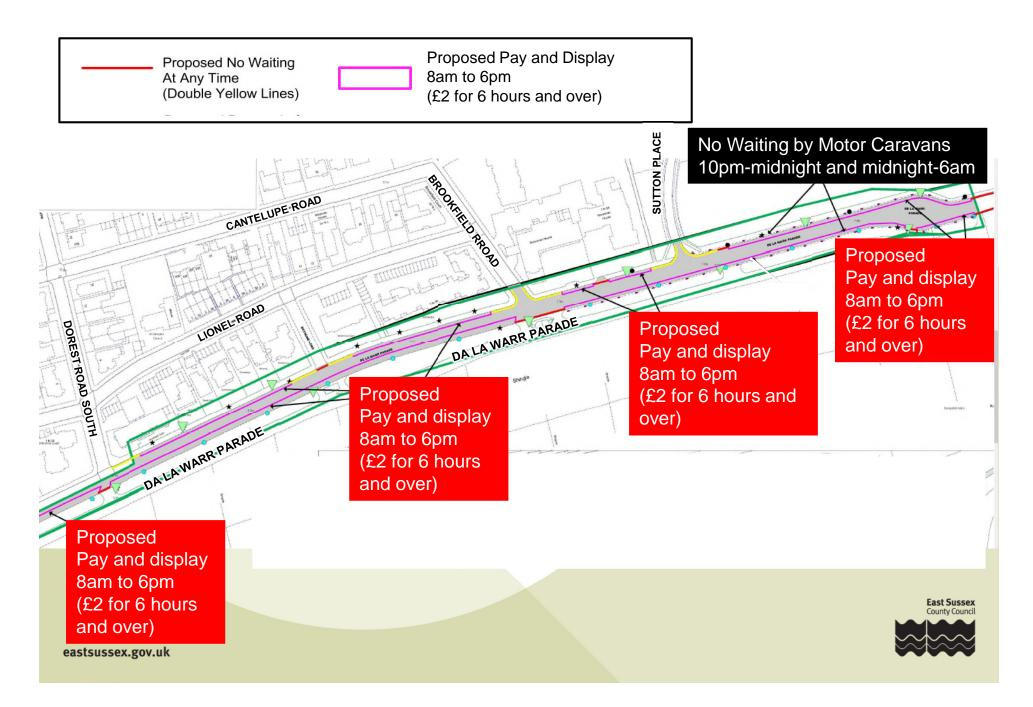


Site 18 - West Zone Bexhill



Site 20 - Seafront Zone & Galley Hill Bexhill











View 1 - Looking eastwards along Lionel Road





View 2 - Looking eastwards along Lionel Road

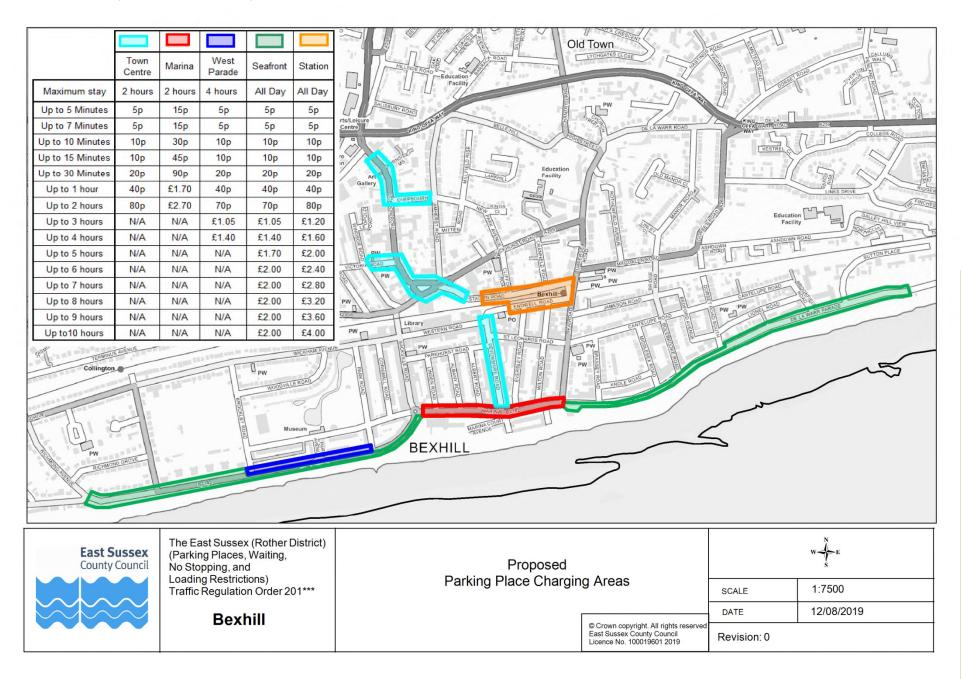




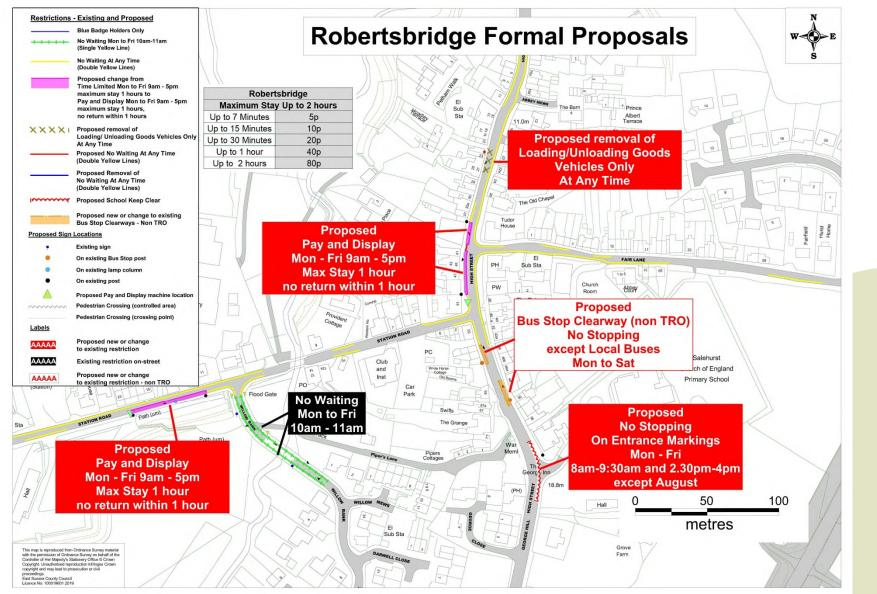
View 3 - Looking eastwards along Lionel Road



Bexhill Pay and Display Locations and Tariffs



Site 22 - High Street and Station Road, Robertsbridge

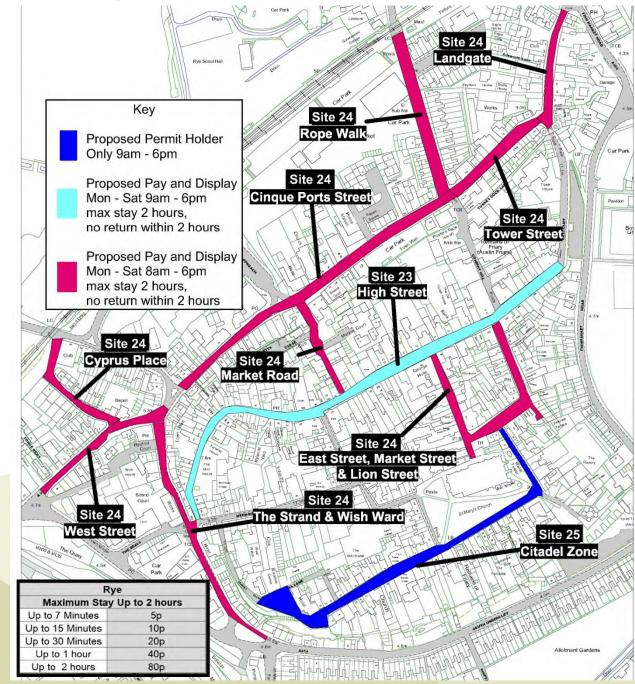


East Sussex County Council



30

Sites 23, 24 and 25 - Rye



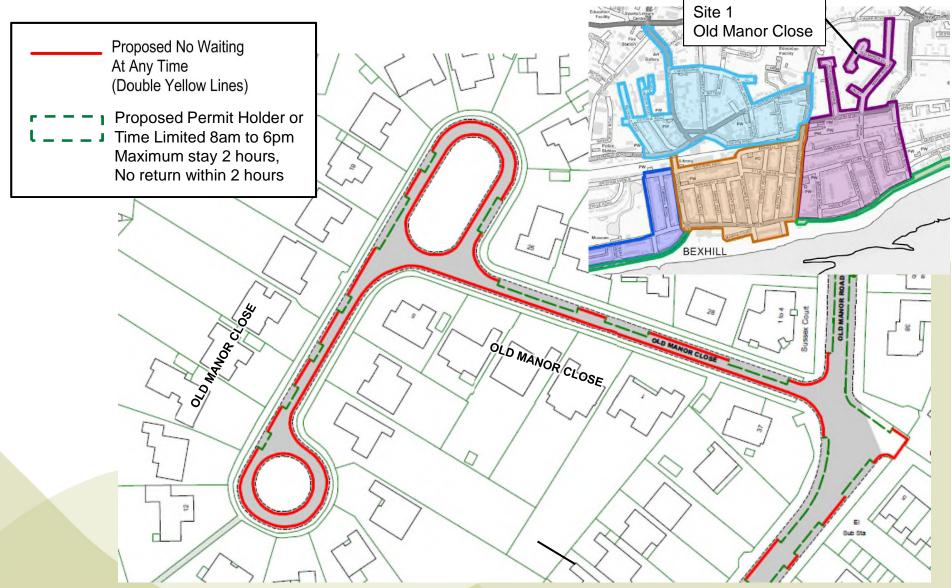
East Sussex County Council

Appendix 2





Site 1 - Old Manor Close East Zone Bexhill – Revised proposal



East Sussex County Council

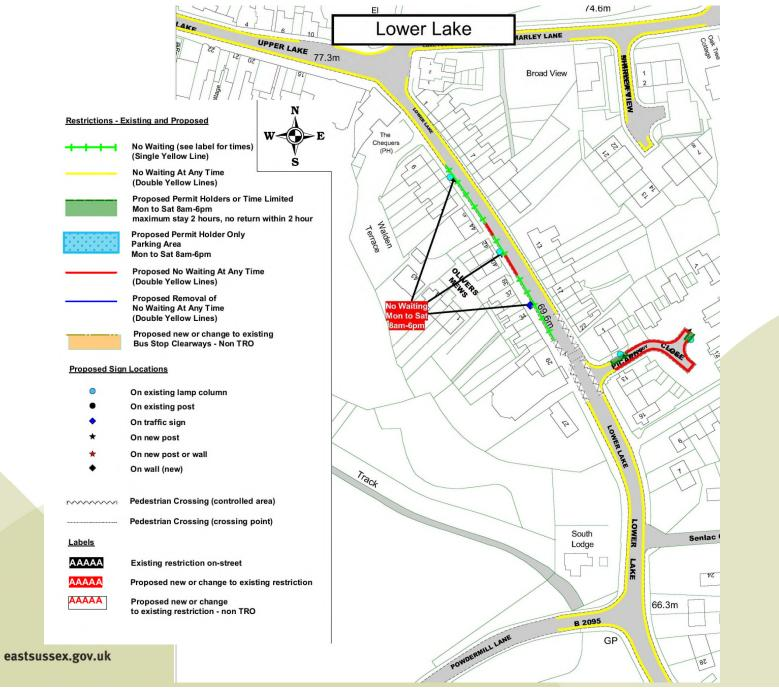


Appendix 3



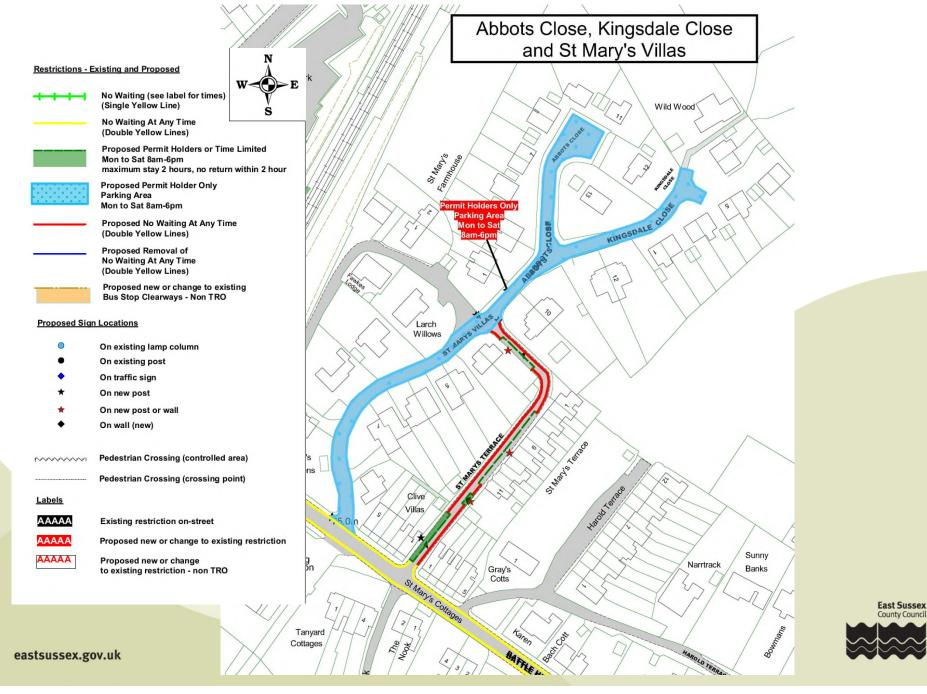


Site 1 – Lower Lake, Battle

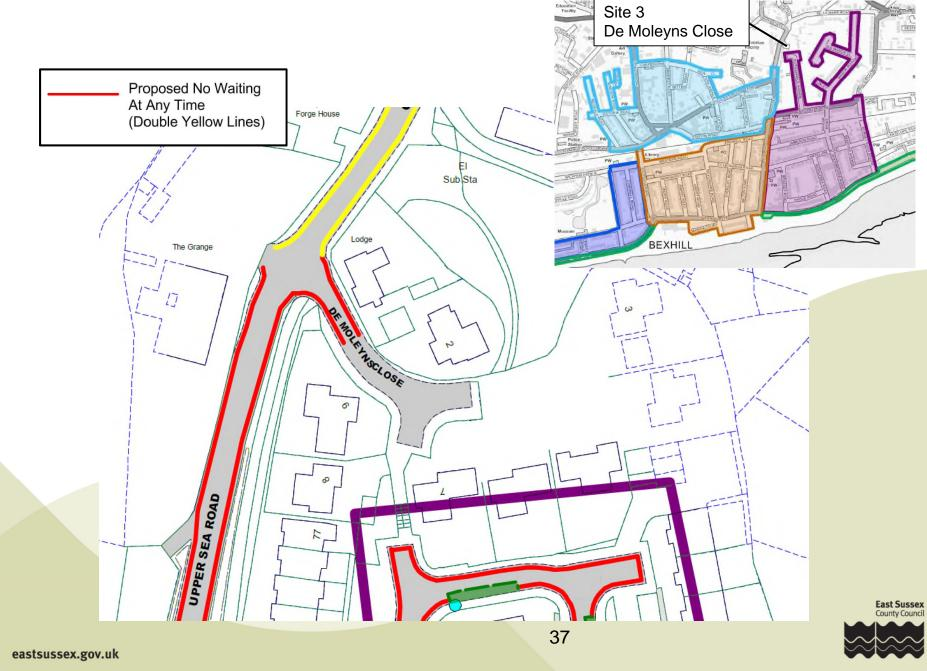




Site 2 – Abbots Close, Kingsdale Close and St Mary's Villas



Site 3 – De Moleyns Close Bexhill



Traffic Regulation Order:

Rother Parking Proposals



